

### PORTSMOUTH SCHOOL DEPARTMENT

# PLANS FOR THE IMPROVEMENTS OF PORTSMOUTH HIGH SCHOOL RUNNING TRACK

50 ANDREW JARVIS DRIVE, PORTSMOUTH, NH. 03801

### **OWNERS INFO**

PORTSMOUTH SCHOOL DEPARTMENT

MR. KENNETH LINCHEY
50 CLOUGH DR.
PORTSMOLITH NH 03801







PORTSMOUTH HS. RUNNING TRACK FOR ILLUSTRATIVE PURPOSES ONLY

### **AUGUST 2019**

Prepared By

Weston & Sampson

100 INTERNATIONAL DR #152, PORTSMOUTH, NH 03801 1 (603) 431-3937 1 (800) 726-7766 www.westonandsampson.com

## CONSTRUCTION DOCUMENTS

### SHEET INDEX

C1.00	COVER
L1.00	EXISTING CONDITIONS PLAN
L2.00	SITE PREPARATION & MATERIALS PLAN
L3.00.	CONSTRUCTION DETAILS

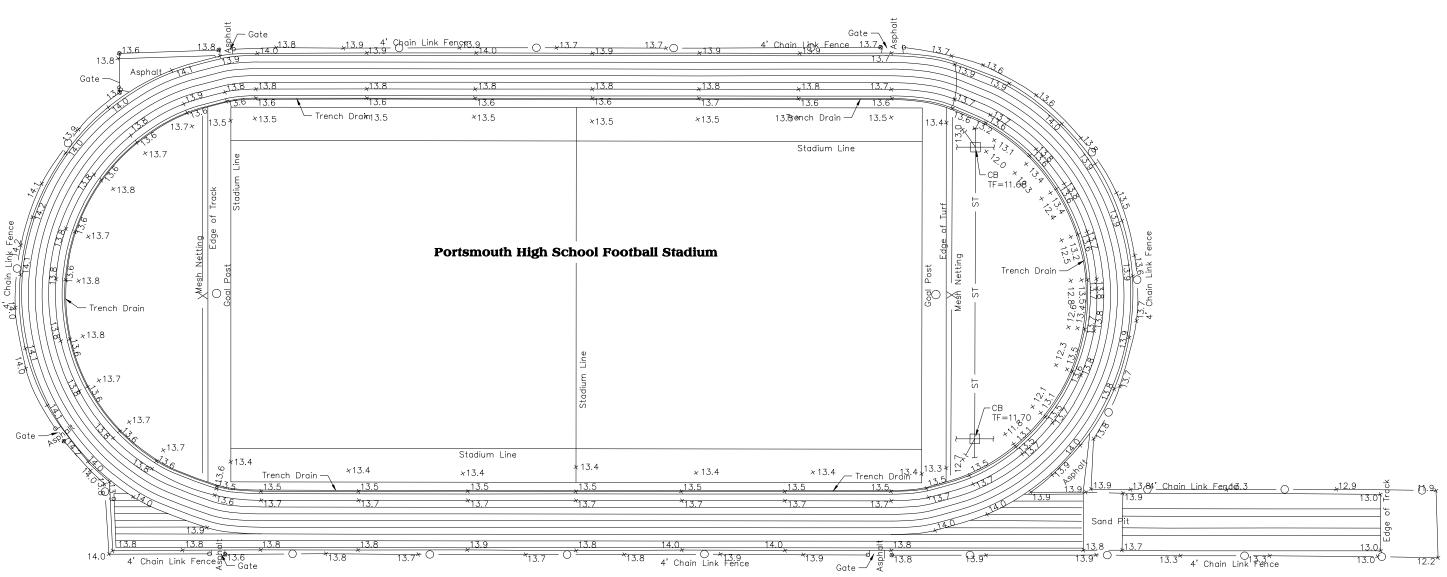
#### LEGEND


O—O—O—CHAIN LINK FENCE (LIMIT OF WORK LINE SHALL BE THE EX. TRACK FENCE) ELEVATION SPOT SHOTS

× 13.5

#### SURVEY NOTES:

- 1. UNDERGROUND UTILITY LOCATIONS SHOWN HEREON ARE BASED ON UTILITY EVIDENCE VISIBLE AT GROUND SURFACE AND RECORD DRAWINGS AND ARE SUBJECT TO FIELD VERIFICATION BY EXCAVATION. UTILITIES SHOWN DO NOT PURPORT TO CONSTITUTE OR REPRESENT ALL UTILITIES LOCATED UPON OR ADJACENT TO THE SURVEYED PREMISES.
- 2. SURVEY PERFORMED BY WESTON & SAMPSON PE, LS, LA, PC. IN JUNE 2019.
- 3. CONTOURS AND ELEVATIONS SHOWN ON NAVD88 VERTICAL DATUM BASED ON GPS OBSERVATIONS.
- 4. NORTH ORIENTATION IS BASED ON GPS OBSERVATIONS TAKEN AT THE TIME OF THE FIELD SURVEY. MAPPING PREPARED ON NAD83 STATE PLANE COORDINATE SYSTEM NEW HAMPSHIRE ZONE.





Weston & Sampson 100 INTERNATIONAL DR #152, PORTSMOUTH, NH 03801 1 (603) 431-3937 1 (800) 726-7766 www.westonandsampson.com

Consultants:	
Revisions:	

Revi	sions:	
No.	Date	Description
Seal		
Issu	ed For:	
		STRUCTION CUMENTS

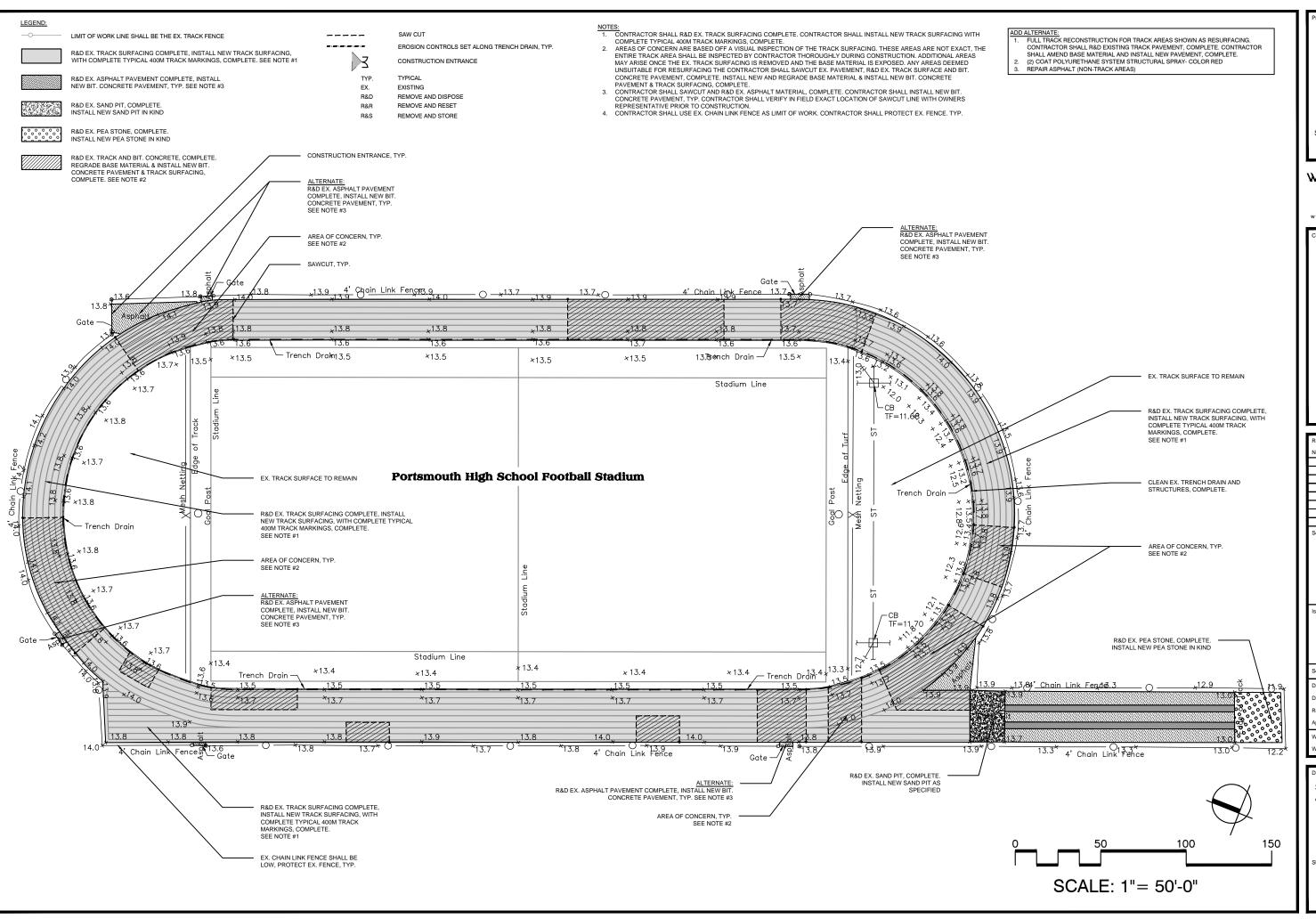
AS NOTED AUGUST, 2019 W&S File No:

**EXISTING** CONDITIONS PLAN

150

100

SCALE: 1"= 50'-0"





Weston & Sampson 100 INTERNATIONAL DR #152, PORTSMOUTH, NH 03801 1 (603) 431-3937 1 (800) 726-7766 www.westonandsampson.com

Consultants:

Revisions:

No. Date Description

Revi	sions:	
	Date	Description
		,
Seal		
Issue	ed For:	
		STRUCTION CUMENTS

 Scale:
 AS NOTED

 Date:
 AUGUST, 2019

 Drawn By:
 EJA

 Reviewed By:
 MSM

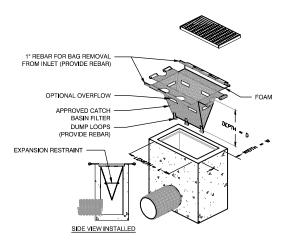
 Approved By:
 MSM

 W&S Project No:
 W&S File No:

Drawing Title:
SITE PREPARATIONS
& MATERIALS PLAN
Sheet Number:

L2.00

COPYRIGHT 2016 WESTON & SAMP



RESILIENT TRACK SURFACE
SEE SPECIFICATIONS.

1 ½\* BITUMINOUS CONCRETE TOP
COURSE
2 ½\* BITUMINOUS CONCRETE
BOTTOM COURSE

AMEND EX. COMPACTED DENSE
GRADED CRUSHED STONE

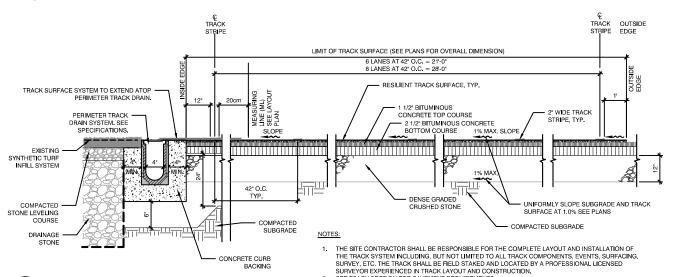
COMPACTED SUBGRADE

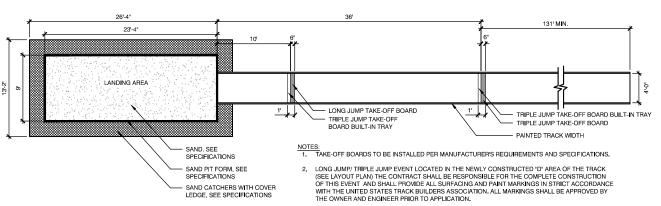
INLET SEDIMENT CONTROLS
SCALE: NTS

TRACK SECTION (FOR REFERENCE ONLY) ALTERNATE

TRACK SECTION

SCALE: NTS





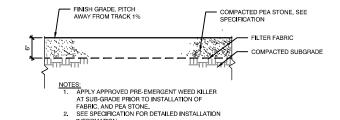
2. SEE TRACK SECTION FOR PAVEMENT REQUIREMENTS.

- 3. SAND SHALL BE INSTALLED OVER DRAINAGE FABRIC AND CRUSHED STONE FOR DRAINAGE, INSTALL 4" HDPE PERF, PIPE WITHIN CRUSHED STONE AND CONNECT TO CLOSEST CATCH BASIN, SLOPE PIPE TO DRAIN.
- 4. DIMENSIONS MAY VARY DEPENDING ON PRODUCT SELECTED.
- CONTRACTOR SHALL COORDINATE THE LOCATION OF THE TAKE OFF BOARDS WITH THE OWNER AND ATHLETIC DIRECTOR FOR APPROVAL PRIOR TO INSTALLATION.


BITUMINOUS CONCRETE TOP COURSE
BITUMEN TACK COAT
BITUMINOUS CONCRETE BINDER COURSE
COMPACTED GRAVEL
BORROW MIXED WITH
PULVERIZED
ASPHALT
COMPACTED SUBGRADE

NOTE: 1. CONTRACTOR TO PROVIDE SMOOTH TRANSITION WHERE NEW PAVEMENT ABUTS EXISTING PAVEMENT, TYP.

BITUMINOUS CONCRETE PAVEMENT
SCALE: NTS



WARNING TRACK SURFACE



100 INTERNATIONAL DR #152, PORTSMOUTH, NH 03901 1 (603) 431-3937 1 (800) 726-7766 www.westonandsampson.com

Consultants:

Revi	sions:	
No.	Date	Description
$\Box$		
Seal		

CONSTRUCTION DOCUMENTS

Scale: AS NOTED

Date: AUGUST, 2019

Drawn By: EJA

Reviewed By: MSM

Approved By: MSM

W&S Project No: W&S File No:

CONSTRUCTION
DETAILS

haat Numbar

L3.00

6 LONG JUMP/ TRIPLE JUMP PIT PLAN
SCALE: NTS

PYRIGHT 2016 WESTON & SAMPS